Unmanned Aircraft Systems in the University of California System

BRANDON STARK, DIRECTOR CENTER OF EXCELLENCE ON UNMANNED AIRCRAFT SYSTEM SAFETY UNIVERSITY OF CALIFORNIA, MERCED BSTARK2@UCMERCED.EDU

Topics

Role of the Center on UAS Safety

UASs in the UC System

Authorization Process for UC UASs

UC UAS Management

Upcoming UAS Laws

Student Drone Clubs

Enforcement of UAS Policies

Center of Excellence on Unmanned Aircraft System Safety

Coordinate the development of UC UAS policies through taskforces/working groups

Act as a point of contact for FAA for UAS registration and flight operations (Sec 333 and Public COA)

Ensure compliance with federal/state regulations

Provide assistance in UAS registrations, operations

Develop internal UC policies on certification and flight safety training

Implement effective reporting mechanisms

Act as a central repository for all UAS policies (Federal, State, UC)

Assess and manage risk for UC UAS operations

Enable UAS safety research through effective reporting systems

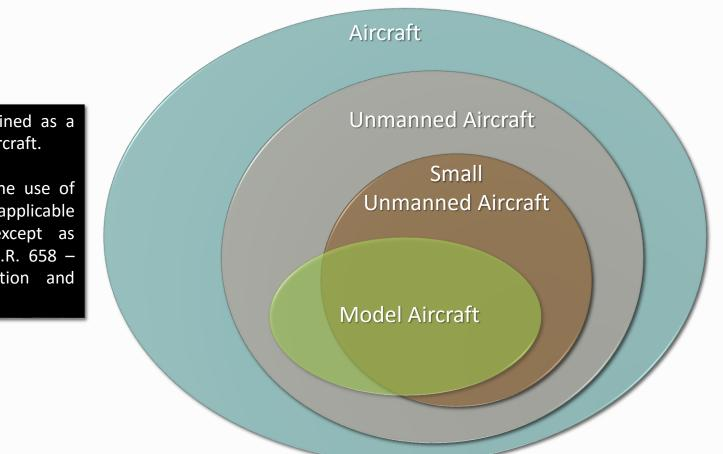
Guidance

- 1. Any UAS operated by the UC within the United States National Airspace is subject to FAA rules and regulations
- 2. Any UAS operated by a public university must apply to the FAA and receive either a Public Certificate of Authorization (COA) or a Section 333 Exemption.
- 3. A Public COA allows the UAS to be used only for the limited public purposes or activities specified in the approved COA.
- 4. A Section 333 Exemption allows certain UASs to be used for commercial purposes as specified in the approved exemption.
- 5. The UC must obtain authorization for any faculty, staff, or student operating or using a UAS in connection with or as part of his/her UC activities
- 6. Any UAS operated by UC faculty, staff, or students in connection with or part of his/her official activities does not qualify as a hobby or recreational use.

UAS or Model Aircraft

Model Aircraft are defined as a subset of Unmanned Aircraft.

Any law that affects the use of Unmanned Aircraft is applicable to Model Aircraft, except as noted in Sec 336 in H.R. 658 – "The FAA Modernization and Reform Act of 2012"

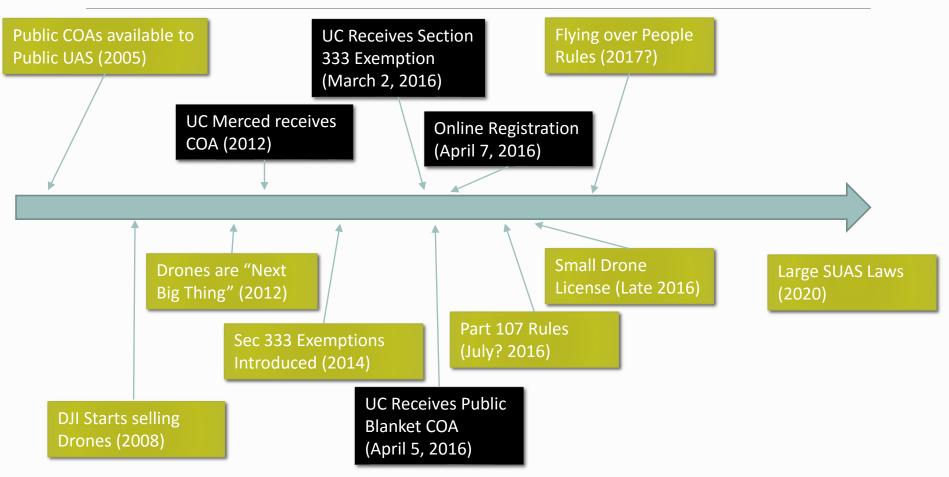


Model Aircraft

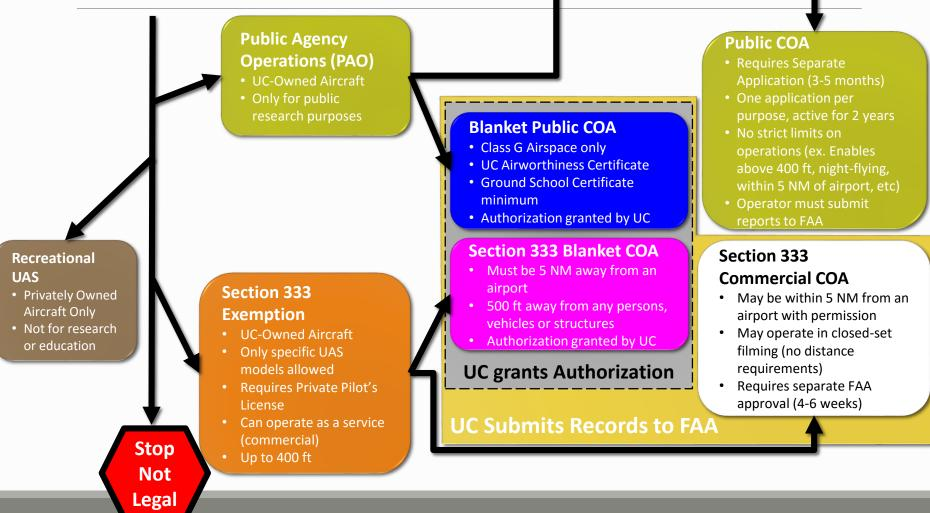
Model Aircraft is defined as

- 1. Capable of sustained flight in the atmosphere;
- 2. Flown within visual line of sight of the person operating the aircraft; and
- 3. Flown for hobby or recreational purposes

UAS Roadmap



UC UAS Authorization Flowchart



4/12/2016

FAA Sec 333 Approved Aircraft

DJI Phantom 1, DJI Phantom 2, DJI Phantom 2 Vision, DJI Phantom 2 Vision+, DJI Phantom 3, DJI F550 FlameWheel, DJI Inspire 1, DJI Spreading Wing series,

3D Robotics Iris, 3D Robotics Iris+, 3D Robotics X8, 3D Robotics X8+, 3D Robotics Solo, 3D Robotics Aero-M,

PrecisionHawk Hawkeye Mk-III,

Draganflyer X4-ES, Draganflyer X4-P, Draganflyer X6, Draganflyer Guardian,

CyberQuad Maxi and the

15/36 aircraft models were rejected by the FAA

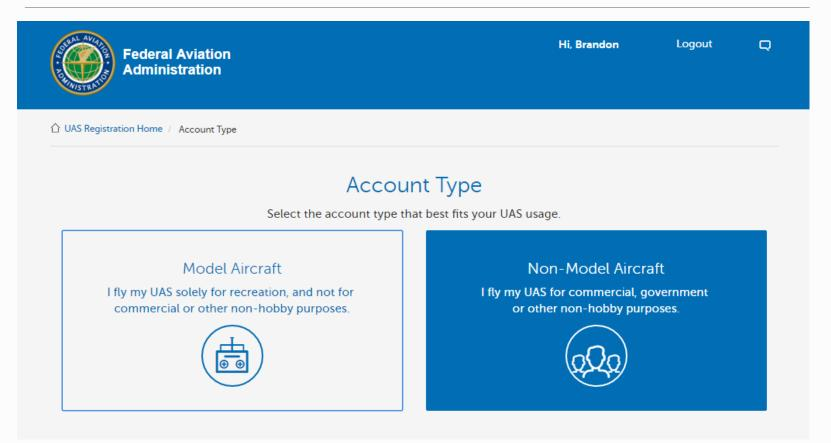
Pulse Aerospace VAPOR 55

Petition to Increase List of Approved Aircraft is in progress

New Online Registration



Online Registration



Online Registration

1 UAS Registration Home / Account Type / Organization Profile

PROFILE

INVENTORY

Your Profile

To edit your profile, click the Edit button at the bottom of the page.

Applicant

(or Authorized Representative)

LAST NAME Stark TITLE Director, Center of UAS Safety PHONE ALT EMAIL	
PHONE ALT EMAIL brandon.stark@gma	
	iil.com
Drganization Information	
ORGANIZATION NAME Regents of the University of California	
DBA	

Currently, we're letting the individuals complete the registration under the name of "Regents of the University of California"

While it would be more uniform for a centralized approach, it may not be as effective. This will be a discussion topic for the summer Advisory Board

UAS Registration

AND STREET		Ad	ld Nev	w UAS	5		×	Q
	UAS TYPE Selec	t UAS Type	T	NICKNAM	1E Enter a	Nickname		EMS \$0.00
Your S	MANUFACTURER Ente	r a Manufacturer		MODEL	Enter a	Model	de	IUAS
Your cart i	SERIAL NUMBER Ente	r a Serial Number		SERIAL	NUMBER NOT APPLICAB	LE		
Your F		Cancel			Add			
NICKNAME	MANUFACTURER	MODEL	SERIAL I	NUMBER	REGISTRATION	ISSUED	EXPIRES	
Phantom 2	Vi DJI	Phantom 2 V	PH645	454772	FA3XKW7ELR	04/01/2016	04/01/2	2019

FAA Aircraft Registry

Aircraft Inquiries	FAA Home » Lice	nses & Certificates » Aircraft Certification :	registrations, but is								
Serial Number			FAA RE	EGISTRY	expected mid-2016						
Name				uiry Results	expected mid-2010						
Make / Model											
Engine Reference	Name: REGENTS OF THE UNIVERSITY OF CALIFORNIA										
Dealer	Sorted By: N-Number										
Document Index											
State and County	Data Updated each Federal Working Day at Midnight										
Territory and Country											
Pending / Expired / Canceled Registration Reports			% X		ter						
Recent Registration	Showing 1 - 7 of 7 (Page 1 of 1)										
N-number Availability	N-Number	Serial Number	Manufacturer Name		Name						
 Request A Reserved 			Model		Address						
	N-Number 12UC DC-3DRQ1		3D ROBOTICS	REGENTS OF THE UNIVERSITY OF CALIFORNIA							
- Online			DIY QUAD KIT								
- In Writing	<u>539UU</u>	DC1	UTAH STATE UNIVERSITY REGENTS OF THE UNIVERSIT		TY OF CALIFORNIA						
 Reserved N-Number Renewal 			AGGIE AIR MINION								
- Online	591EC	201508251	PHOENIX AERIAL SYSTEMS	REGENTS OF THE UNIVERSITY OF CALIFORNIA OF BEHALF							
Dennetten bisserti			S1000								
 Request for Aircraft Records 	591FC	MESA-IRIS001	3D ROBOTICS	REGENTS OF THE UNIVERS	TY OF CALIFORNIA						
- Online			IRIS+								
Help	0071410	55 00 00404			7/05 04/502044						
Main Menu	637WC	EB-03-22184	SENSEFLY EBEE	REGENTS OF THE UNIVERSITY OF CALIFORNIA							
Aircraft Registration											
Aircraft Downloadable	<u>658YU</u>	MESA-SS-01	UC MERCED	REGENTS OF THE UNIVERSITY OF CALIFORNIA							
Database			SKYSURFER								
Definitions	659NS	MESA-AT-01	UC MERCED	REGENTS OF THE UNIVERS	TY OF CALIFORNIA						
N-Number Format			AIRTITAN								
Registrations at Risk											
Contact Aircraft Registration			Showing 1 - 7	of 7 (Page 1 of 1)							

The FAA has not developed

a registry for the new online

Sec 333 Obligations

All Sec 333 Flight Operations must submit a Project Packet to the UC

- Date and times of the flights;
- Purpose of the flight;
- Name and certificate number of the PIC;
- Geographic location of the flights and, if applicable, a map of the area with sufficient detail to assess possible obstacles or hazards for the flight;
- A listing of any airports or heliports within 5 NM of the proposed flight area as well as the location of any structures or hazards to the flight;
- Name and contact information for the University UAS Operations Manager;
- Maximum operating altitude;
- What sensor or payload is necessary to successfully complete the mission and whether the sensor selected requires a separate Sensor Operator to ensure the safe completion of the flight;
- Locations for the PIC, Observers, and Sensor Operator (if any);
- Contact information for local first responders such as fire and rescue or police;
- Contact information for local ATC controlling facility (if applicable);
- Copy of the COA governing the flight;
- Copy of the NOTAM for the flight operations;
- Sectional chart overlay, if available, of the operation area with special focus on possible air traffic deconfliction areas.

Sec 333: The Fine Print

The UAS may not be operated over congested or densely populated areas.

The University shall report any incident, accident, or flight operation that transgresses the lateral or vertical boundaries of the operational area as defined by an applicable COA will be reported to the FAA's UAS Integration Office (AFS-80) within 24 hours.

The University shall comply with the periodic reporting requirements contained in the applicable COA.

Sec 333: Documentation Requirements

Post Flight Summaries

- The University will maintain Post Flight Summaries using manufacturer provided checklists or, if unavailable, using a **Post Flight Summary form**. The Post Flight Summary form may be used to establish the operational history of the UAS, as necessary.
- Incident Reports
 - The University will maintain a record of any accidents, incidents or deviations encountered using an **Incident Report form**.
- Lost-Link Report
 - The University will maintain records of any lost-link encountered using a **Lost-Link form**.
- Maintenance Records
 - The University will maintain records of all required UAS maintenance, preventative maintenance, inspections, repairs, modifications, alterations and overhauls using the Maintenance Log.

• Flight Logs

• The University shall maintain a record of all flights using the **Flight Log**.

FAA Reporting Requirement

- The University shall document all operations associated with UAS activities as required by the applicable COA.
- To ensure compliance with FAA reporting requirements under a University's COA, the following information must be maintained for each UAS flight:
 - Operator name, and exemption/aircraft registration no.'s;
 - UAS types and models;
 - All operating locations, to include location city/name and latitude longitude;
 - Number of flights (per location, per aircraft);
 - Total aircraft operational hours;
 - Takeoff and Landing damages;
 - Equipment malfunctions.

Blanket COA

Requires a pilot with one of the following certificates

- Airline transport
- Commercial
- Private
- Recreational
- Sport

Must operate at least 500 ft from all nonparticipating persons, vessels, vehicles and structures

 The only people declared as not nonparticipating is the pilot, visual observer, any trainees or flight essential personnel.

Must be operated over private or controlled-access property with permission from the property owner/controller or authorized representative Specific Aircraft Only

Flights at or below 400 ft

Aircraft under 55 lbs

Operate during VFR conditions during daylight only

Operate within VLOS

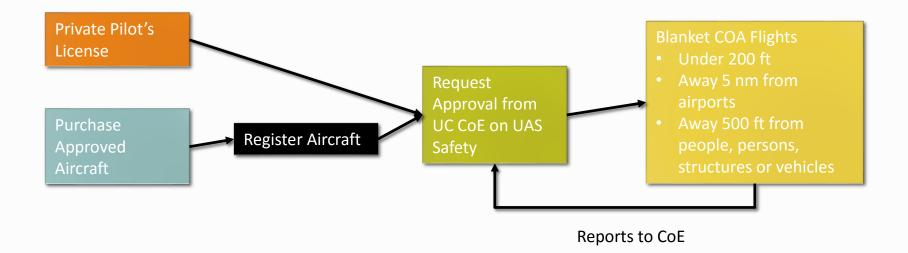
5 NM away from an airport tower

3 NM away from an untowered airport with instrument flight procedures

2NM away from an untowered airport without instrument flight procedures

2NM away from a helipad

Section 333 Exemption Flow – Under 400 ft



Sec 333 COA

Requires a pilot with one of the following certificates

- Airline transport
- Commercial
- Private
- Recreational
- Sport

Must operate at least 500 ft from all nonparticipating persons, vessels, vehicles and structures

 The only people declared as not nonparticipating is the pilot, visual observer, any trainees or flight essential personnel.

Must be operated over private or controlled-access property with permission from the property owner/controller or authorized representative Flights at or below 400 ft

Must apply from FAA

Aircraft under 55 lbs

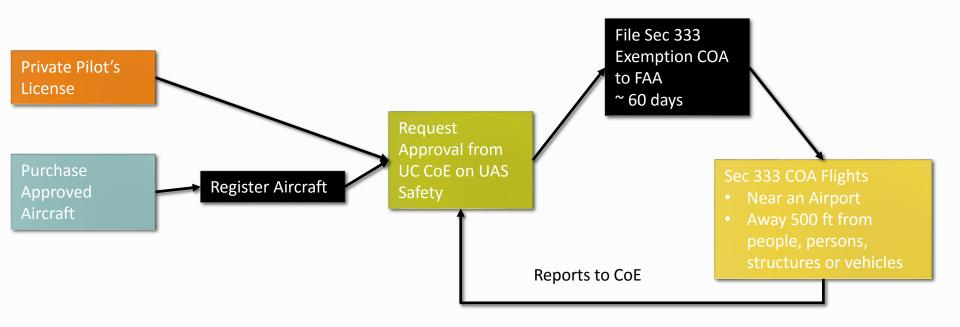
Operate during VFR conditions during daylight only

Operate within VLOS

Requires a letter of agreement from an airport to operate within 5 NM

Must file a NOTAM

Section 333 Exemption Flow – Near airports



Closed Set Blanket COA

Requires a pilot with one of the following certificates

- Airline transport
- Commercial
- Private
- Recreational
- Sport

Requires a veteran pilot with at least 25 hours of logged flight time

May operate within 500 ft of authorized persons

Must be operated over private or controlled-access property with permission from the property owner/controller or authorized representative Flights at or below 400 ft

Aircraft under 55 lbs

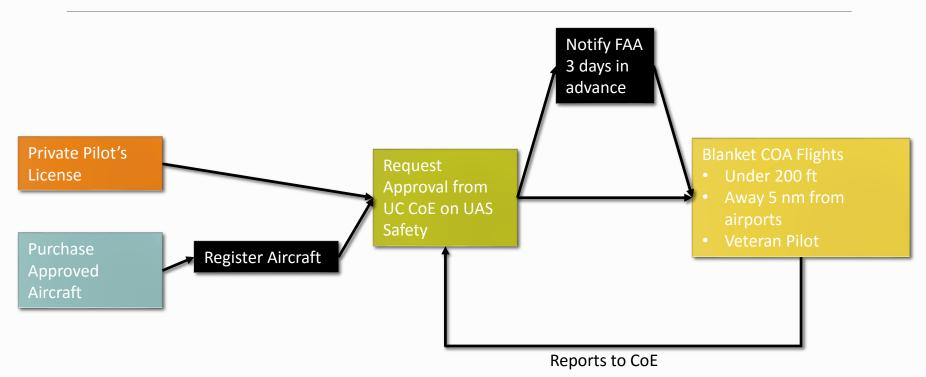
Operate during VFR conditions during daylight only

Operate within VLOS

Requires a letter of agreement from an airport to operate within 5 NM

Must file Project Packet with local FSDO

Section 333 Exemption Flow -Closed Set – Under 200 ft



Public Blanket COA

Requires a pilot with one of the following certificates

- Airline transport
- Commercial
- Private
- Recreational
- Sport

Must operate at least 500 ft from all nonparticipating persons, vessels, vehicles and structures

 The only people declared as not nonparticipating is the pilot, visual observer, any trainees or flight essential personnel.

Must be operated over private or controlled-access property with permission from the property owner/controller or authorized representative Any registered vehicle

Class G Airspace only

Flights at or below 400 ft

Aircraft under 55 lbs

Operate during VFR conditions during daylight only

Operate within VLOS

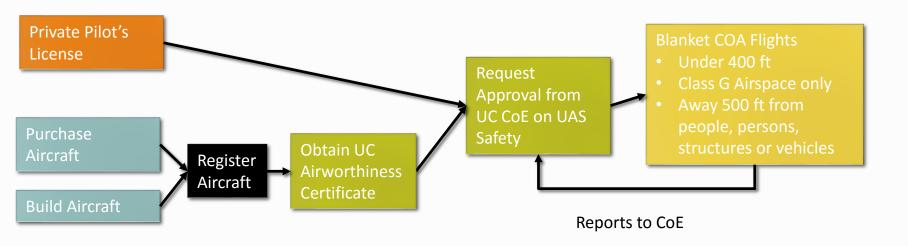
5 NM away from an airport tower

3 NM away from an untowered airport with instrument flight procedures

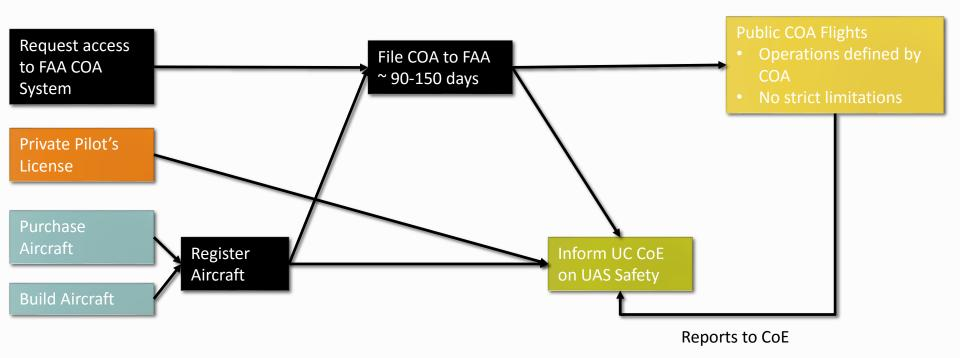
2NM away from an untowered airport without instrument flight procedures

2NM away from a helipad

Public Blanket COA (new)



Public COA



Center on UAS Safety

Develop an educational seminar to inform staff of UAS regulations and UC policies regarding UASs

• Center will propose site visits and interactions

Develop talking points for UAS-related incidents

Develop a biannual newsletter with regulatory updates

Develop a UC System UAS Policy Manual

Center on UAS Safety

Assistance on UAS Registration
Form fillable forms and automatic registration
Sec 333 Forms and Logging Systems
Guidance on Public COA applications
Lists of approved pilots and vehicles
Lists of vetted Sec 333 contractors

Part 107 – Proposed Drone Laws

Similar to Blanket COA

Up to 500 ft, within VLOS, Daylight only, no flying over people

Requires records to be available to the FAA on request

Must have "Drone License"

- Involves taking an FAA-approved knowledge test at a FAA Testing Facility
- Renewable every 2 years

Flight records must be made available to FAA on request

No specifications on what constitutes as flight records

Aircraft not required to receive an Airworthiness Certificate

This provision is one of the exemptions provided by a Sec 333

Part 107 – Proposed Drone Laws – What it doesn't Allow

No flights above 500 ft

No flights at night

No Beyond Line of Sight

No Flying over people

UC System with Part 107

ADVANTAGES

DISADVANTAGES

Need for Sec 333 exemptions and public COAs significantly reduced

Very suitable for most research and commercial needs

Drone License ~ \$200-400 – Suitable for a dedicated researcher or staff member Vague recording requirements

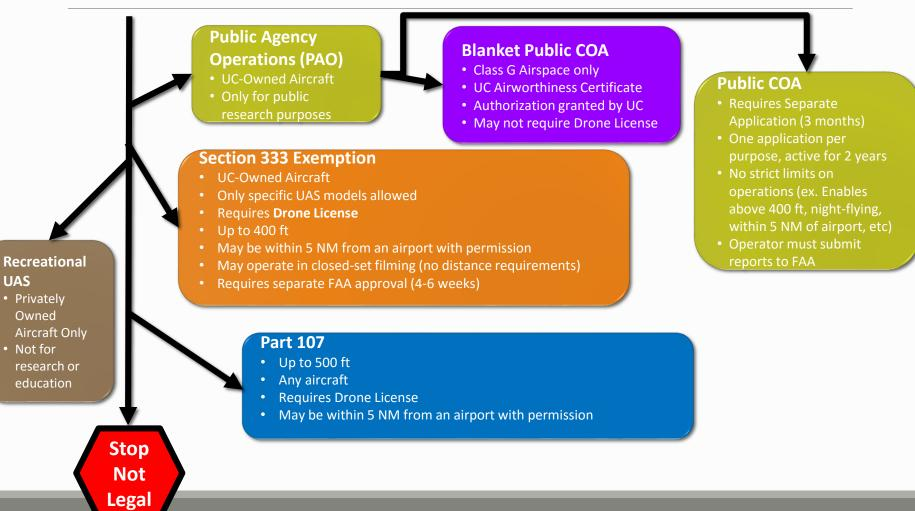
 UC System is the registered owner of the vehicle, hence the system is still liable for making records available

Drone License ~ \$200-400, still not suitable for an academic class

Altitude limit necessitates continued support for Public COAs or Section 333

Restriction on flying over people in place until next round of Proposed Laws (announced on 4/6/2016)

UC UAS Authorization Flowchart (Proposed Laws)



4/12/2016

Example Scenarios

Researcher doing field work off-campus

• Part 107 Rules

Researcher flying above 500 ft

Public COA – Needs to apply to the FAA

School Publicity Filming of Event or Campus

Sec 333 motion picture rules

Researcher flying within an urban environment

- Sec 333 motion pictures or blanket COA, depending on environment
- May fall under proposed MicroUAS Laws (2017)

Proposed UC Policy under Part 107 Rules

(In addition to compliance with Part 107)

UC-owned vehicles must be registered to the Regents of the University of California

All UC UAS pilots must under go an online safety training, similar to the lab safety training offered by EH&S

All UC UAS operations must submitted to the portal prior to operations

All UC UAS operations must be recorded on the portal

While the pre-authorization is not federally mandated, it would serve as an efficient method to double check that Part 107 laws are being followed

Airports Near UC Campuses

UC Merced

Mercy Medical Center - 2.72 m - helipad

UC Davis

University Airport - 1 m - GA, university owned

UC Berkeley

Children's Hospital - 2.47 m - helipad Sandhill - 4.86 m - helipad

UC Santa Cruz

Dominican Santa Cruz Hospital - 4.25 m - helipad

UCLA

Too many to list (11 Helipads) Santa Monica Airport – 3.13 m – Class D airspace

UC Santa Barbara

Santa Barbara Airport - 1 m - Class C airspace Platform Holly - 3.68 m - helipad Elwood Onshore Facility 3.83 m - helipad

UC Irvine

The Atrium - 2.11m Newport Beach Police - 2.3 m - helipad Jamboree Center Helistop - 2.44m - helipad John Wayne - 2.71 m - Class C airspace Centerport - 2.73m - helipad Opus Center Irvine - 2.89m - helipad KCIN Emergency - 3 m - helipad South Coast Metro Center - 3.73m - helipad Costa Mesa Police Dept - 3.82m - helipad

UC San Diego

Scripps Memorial Hospital - 0.6m - helipad UCSD Health System East Campus - 0.71m - helipad Torrey Pines - 1.07m - Gliderport Qualcomm Building N - 2.38m – Helipad *MCAS – 4.93 M – Airport -*

UC Riverside

Johnson - 2.49m - helipad City Hall - 2.76m - helipad Riverside Metro Center - 2.86m - helipad Riverside Community Hospital - 3.13m - helipad *FLABOB - 4.85m - Airport*

UASs in the Classroom

Neither Section 333 or Part 107 Laws enable flying UASs as a part of a class

• Part 107 introduces a new license, but still pricey for students

Currently a flying cage is one of the better solutions

- \$4000-10,000
- Within the cage, FAA has no jurisdiction (ie, no license required).
- UC can develop policies to ensure safe flying

UAS Student Clubs

Student clubs may fall under "Recreational or Hobby" use

• Depends on the nature of the affiliation with the university

Students should be strongly encouraged to join a National Model Aeronautics group (such as the AMA)

- Safety Code
- Minimal Insurance (Secondary)

Recommend the students have a National Model Aeronautic Club charter to establish a clear paper trail of their Hobby/recreational status

The UC still has the authority to set the conditions for access to university property

Including requiring the documentation of recreational flights

No National Aeronautic Group allows for flying over people in an unsafe manner

Enforcement of UAS Policies

Universities may not regulate FAA airspace, but they may put in place policies regarding student use of UAS on their campuses

Laws and Policies traditionally related to state/local police power – including land use, zoning, privacy, trespass can be implemented.

14 CFR 91.13 – Careless or Reckless Operation

Air Navigation is mentioned as contrast to operating an aircraft on the ground

 (a) Aircraft operations for the purpose of air navigation. No person may operate an aircraft in a careless or reckless manner so as to endanger the life or property of another.

Contact Information

Brandon Stark, Director Center of Excellence on Unmanned Aircraft System Safety University of California, Merced <u>bstark2@ucmerced.edu</u>

Telephone by appointment